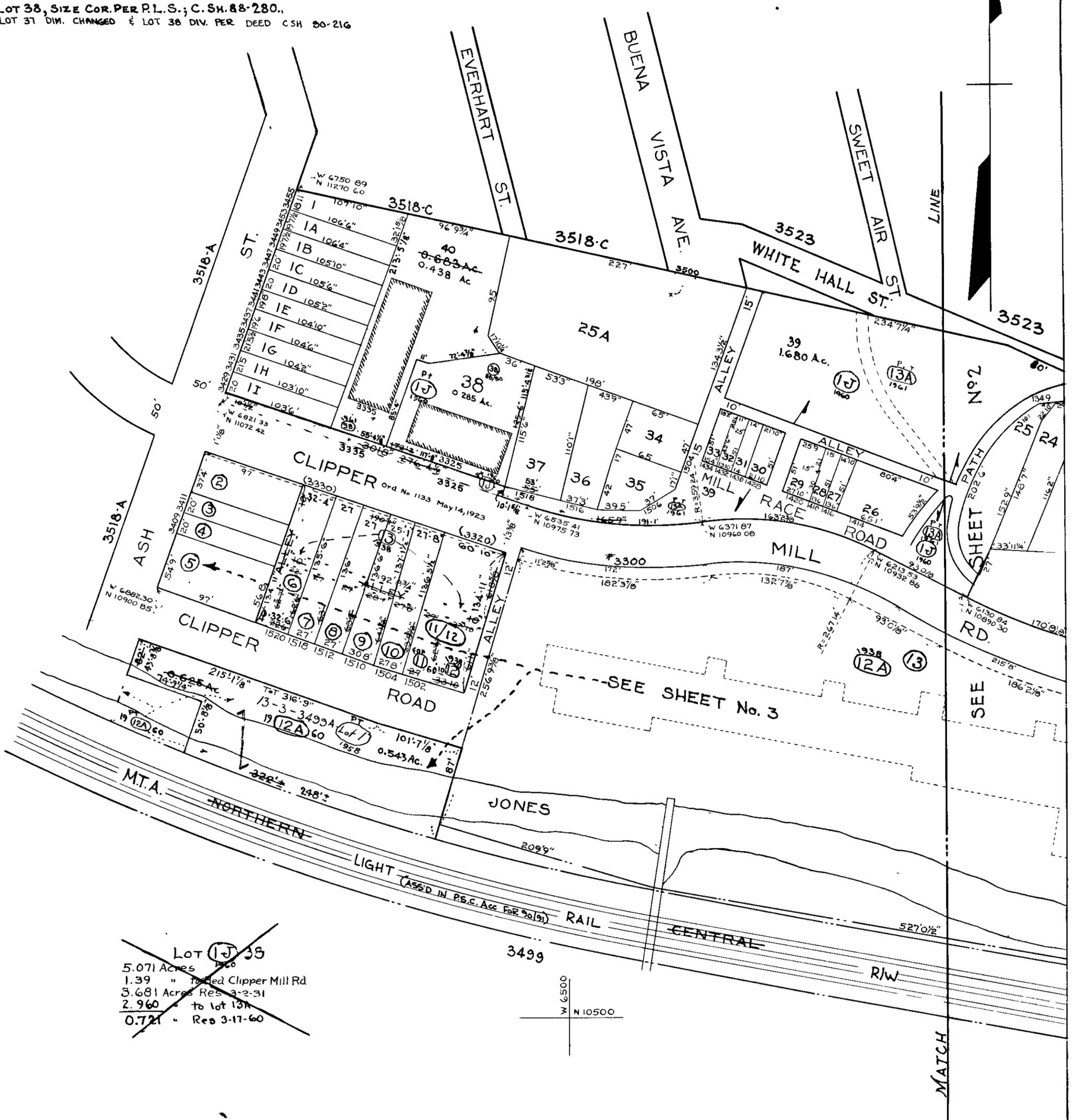


REVISIONS

Bed of Clipper Mill Rd. Per Deed SCL 5192-545 2-2-31
 Lots 9 to 1213 per Survey O.O. C. Sh 1566.
 Lot 1 Divided Per Deed C. Sh 7945
 Lot 1J Divided Per APP C. Sh 8363
 Lot 12A Div. Per Deed C. Sh. 8401.
 Lot 13A Div. Per Deed C. Sh. 8630
 Lot 38 Div. Per Deed, C. Sh. 8678
 Lot 25A HO NO PER P.L.S.; C. SH 76-042 A
Lot 38, Size Cor. Per P.L.S.; C. Sh. 88-280.
 Lot 37 Dim. Changed & Lot 38 Div. Per Deed C. Sh. 80-216



~~Lot 1J 38
 5.071 Acres
 1.39 " to bed Clipper Mill Rd
 3.681 Acres Res 3-2-31
 2.960 " to lot 13A
 0.721 " Res 3-17-60~~

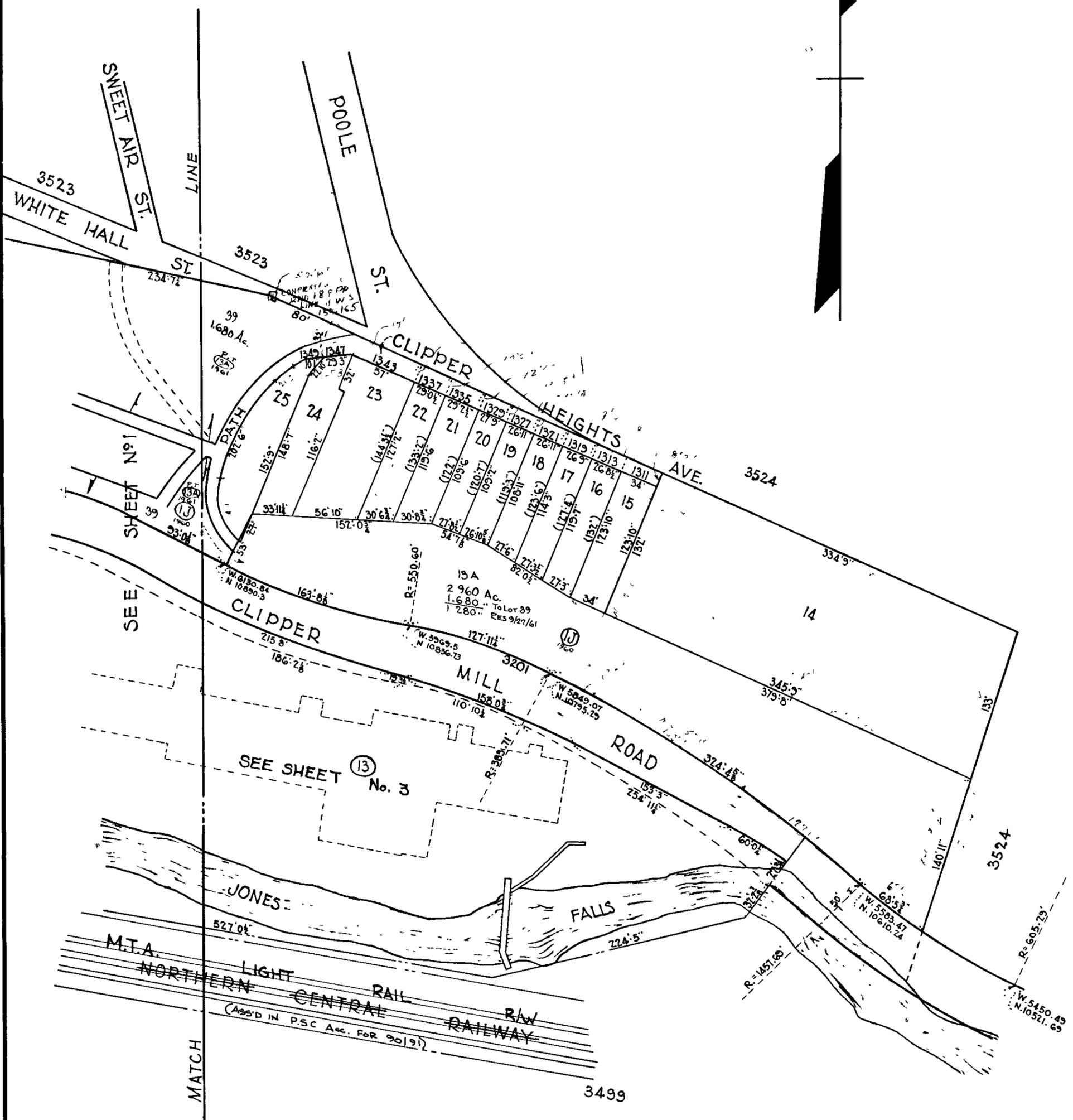
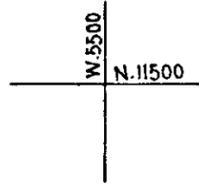
NOTICE
 THIS IS A REAL PROPERTY PLAT AS PROVIDED FOR UNDER ARTICLE 76(1) OF THE CITY CHARTER. IT IS COMPILED FROM TITLE AND OTHER SOURCES AND IS NOT AN AUTHENTIC SURVEY.

SHEETS IN SET 3
 SHEET No. 1

CITY OF BALTIMORE
 DEPARTMENT OF PUBLIC WORKS
 BUREAU OF PLANS & SURVEYS
 PROPERTY LOCATION DIVISION
WARD 13 SECTION 3
BLOCK 3525-B
 SCALE 1 IN. = 80 FT. DATE FEB. 1931.

TRACED BY *Lt. Bousfield*
 LETTERED BY _____
 CHECKED BY _____

REVISIONS
 Lot 1J Divided Per APP C SH 8363
 Lot 13A Div PER DEED C. SH 8630



Lot 1J
 5.071 Ac.
 1.39 " To bed Clipper Mill Rd
 3.681 " Res 3-4-32
 2.960 " Total 13A
 .721 " Res 3-17-60

NOTICE
 THIS IS A REAL PROPERTY PLAT /S PROVIDED FOR UNDER ARTICLE 76() OF THE CITY CHARTER IT IS COMPILED FROM TITLE AND OTHER SOURCES AND IS NOT AN AUTHENTIC SURVEY

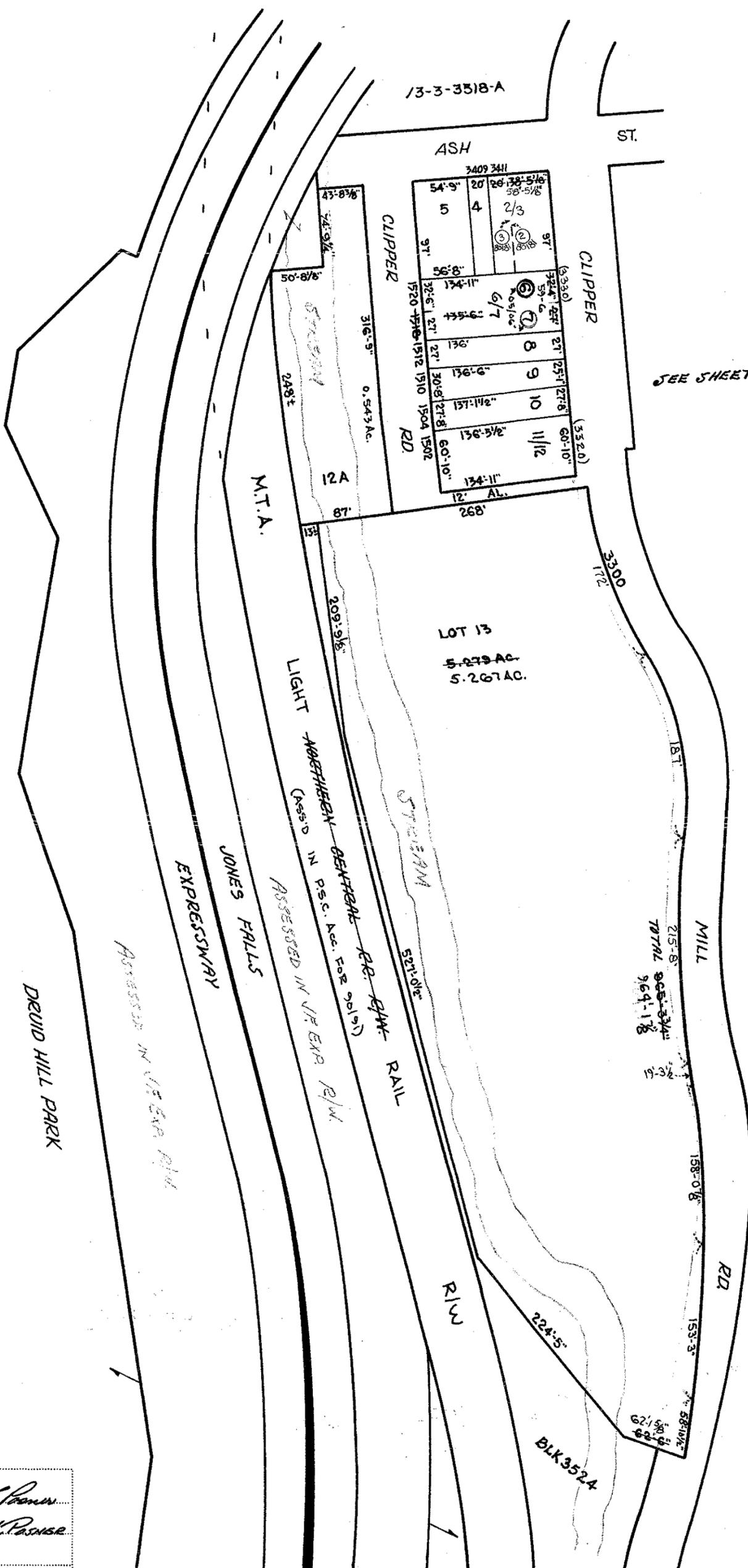
TRACED BY *H. Sienkiewicz*
 LETTERED BY *H. S.*
 CHECKED BY

SHEETS IN SET 3
 SHEET No 2

CITY OF BALTIMORE
 DEPARTMENT OF PUBLIC WORKS
 BUREAU OF SURVEYS
 PROPERTY LOCATION DIVISION
 WARD 13 SECTION 3
 BLOCK 3525-B
 SCALE 1" = 80'-0" DATE Jan. 1952

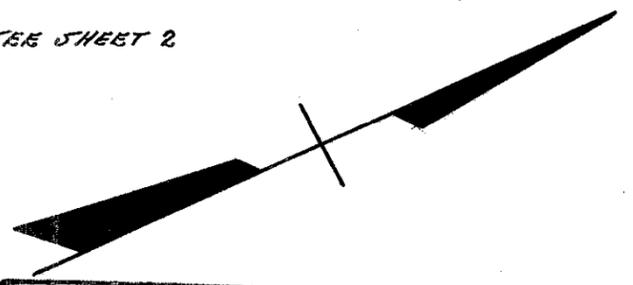
REVISIONS

LOT 2 & 3 COND'S PER PLS. C. SH. 81-065
 LOT 13 PER DEED, C. SH. 93-008
 LOTS 6 & 7 COND' PER O.O. C. SH. 06-214



SEE SHEET No. 1

SEE SHEET 2



NOTICE
 THIS IS A REAL PROPERTY PLAT AS PROVIDED FOR UNDER ARTICLE 76(H) OF THE CITY CHARTER IT IS COMPILED FROM TITLE AND OTHER SOURCES AND IS NOT AN AUTHENTIC SURVEY.

SHEETS IN SET 3
 SHEET No. 3

SEE PLATS LL-16, 285-A-14

CITY OF BALTIMORE
 DEPARTMENT OF PUBLIC WORKS
 BUREAU OF SURVEYS
 PROPERTY LOCATION DIVISION

WARD 13 SECTION 3
 BLOCK 3525-B

SCALE 1" = 100' DATE Oct. 1962

TRACED BY *S.L. Pasnir*
 LETTERED BY *S.L. Pasnir*
 CHECKED BY

13-5-3499

13-3-3518-A

ASH

ST.

CLIPPER

CLIPPER

M.T.A.

LOT 13

5.279 AC.
 5.267 AC.

12A

87'

268'

209.9 1/8'

316.5'

0.543 AC.

12B

268'

112'

181'

215'-8"

TOTAL 968'-3 1/4"

964'-1 1/8"

19'-3 1/2"

158'-0 1/8"

153'-3"

62'-5 1/8"

64'-6"

224'-5"

153'-3"

58'-10 1/2"

BLK 3524

RD

RD

RD

RD

RD

RD

RD

RD

RD

RD

RD

RD

RD

RD

RD

RD

RD

RD

RD

RD

RD

RD

RD

RD

RD

RD

RD

RD

RD

RD

RD

RD

RD

RD

RD

RD

RD

RD

RD